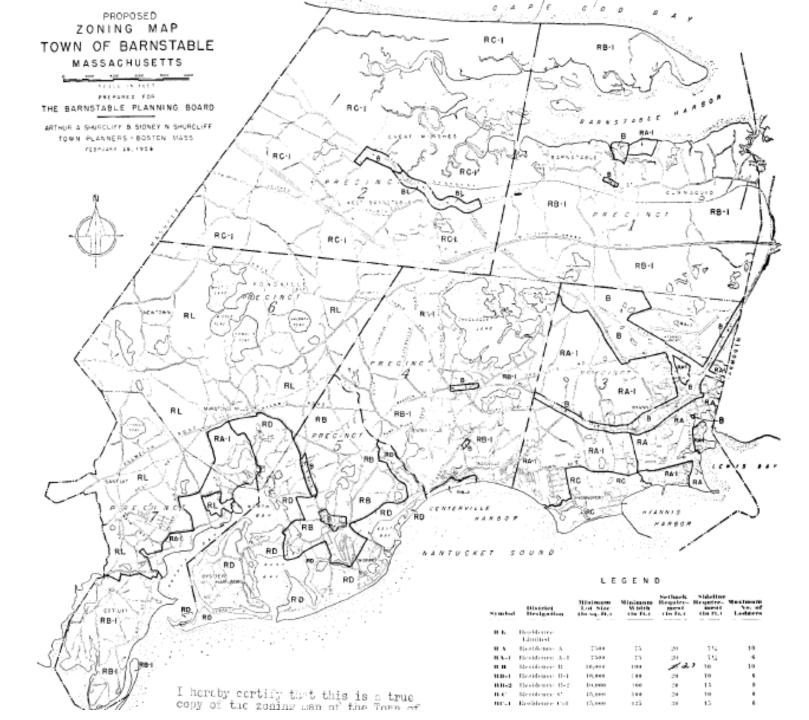
Zoning in Barnstable

- 1926 Establishment of Planning Board
- 1929 All land not used for business or commercial use zoned for residential use only. All commercial use required special permit from BOS
- 1940 Establishment of ZBA

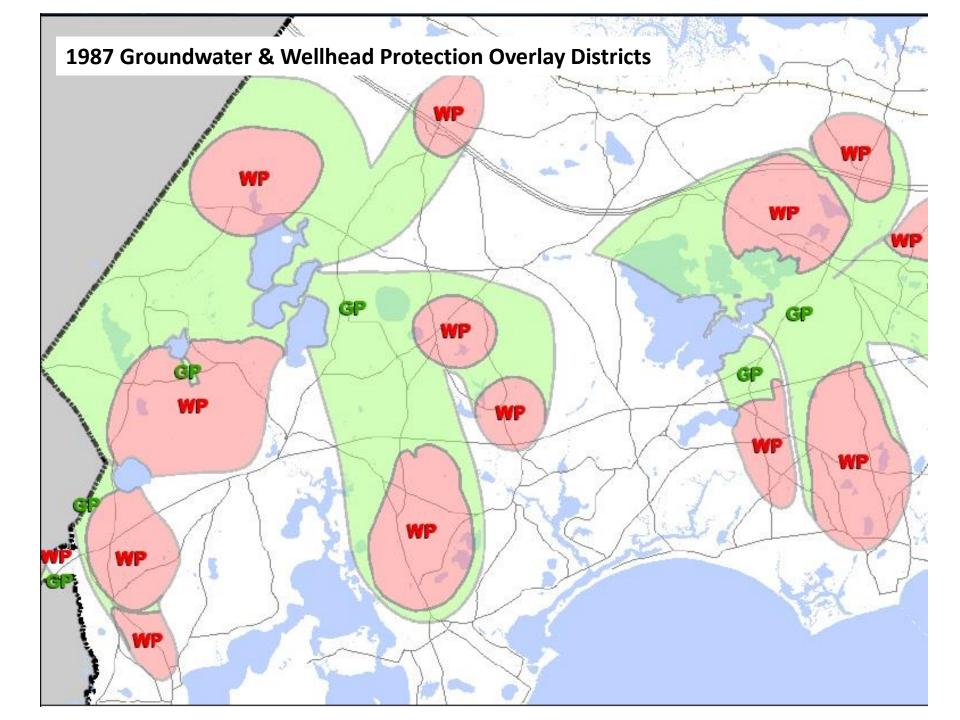
Zoning in Barnstable

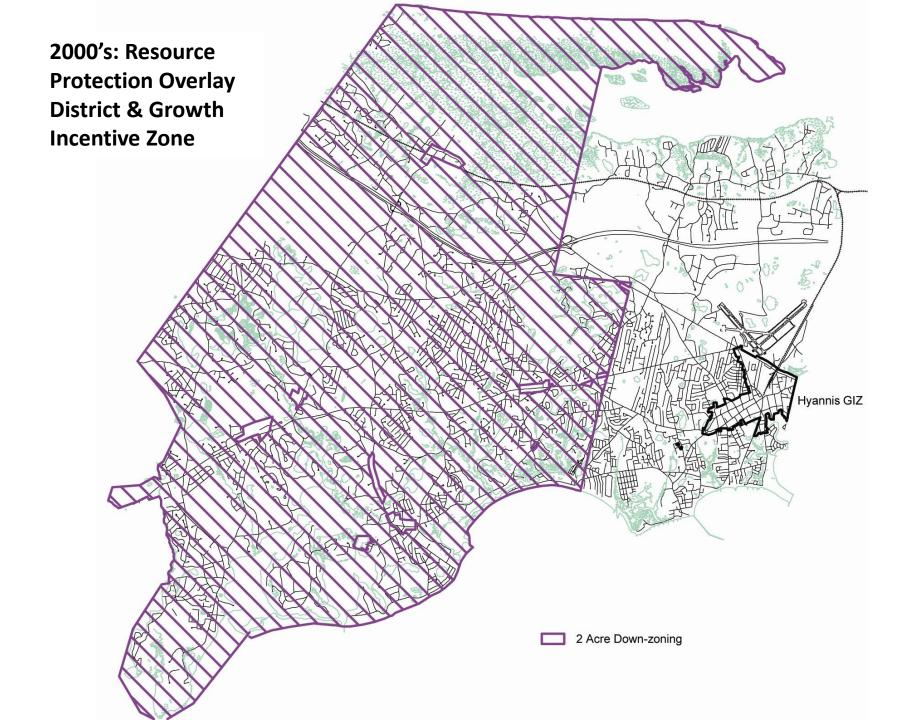
- 1949 First Residential Districts
- 1953 First Commercial Districts
- 1956 Zoning Town-wide

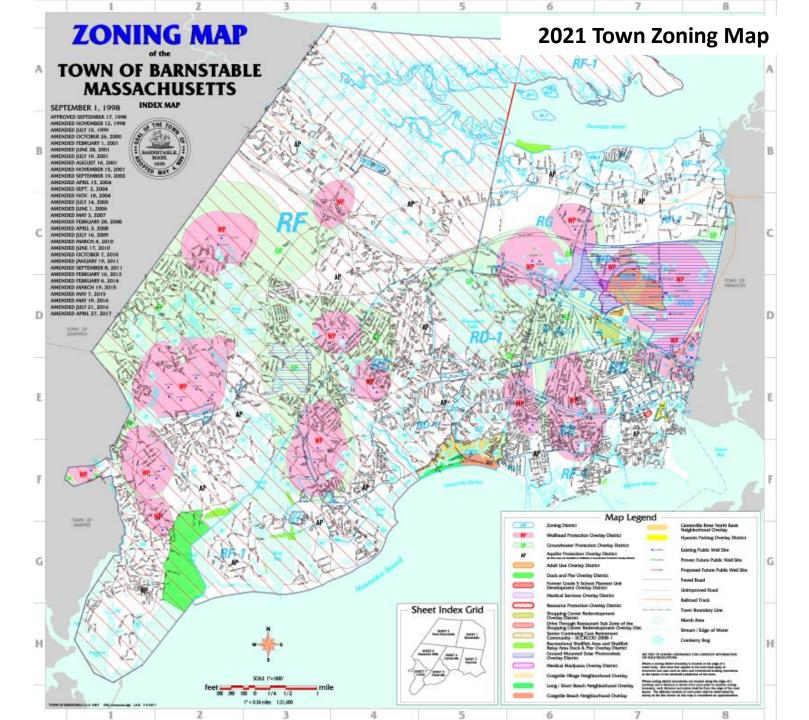


Minimum Lot Area (Square Feet) by Year

1950	7,500	10,000				
1956	7,500	10,000	15,000	20,000		
1969	7,500	10,000	15,000	20,000	35,000	43,560
1979	10,000	15,000	20,000	35,000	43,560	
1985	43,560	65,000				

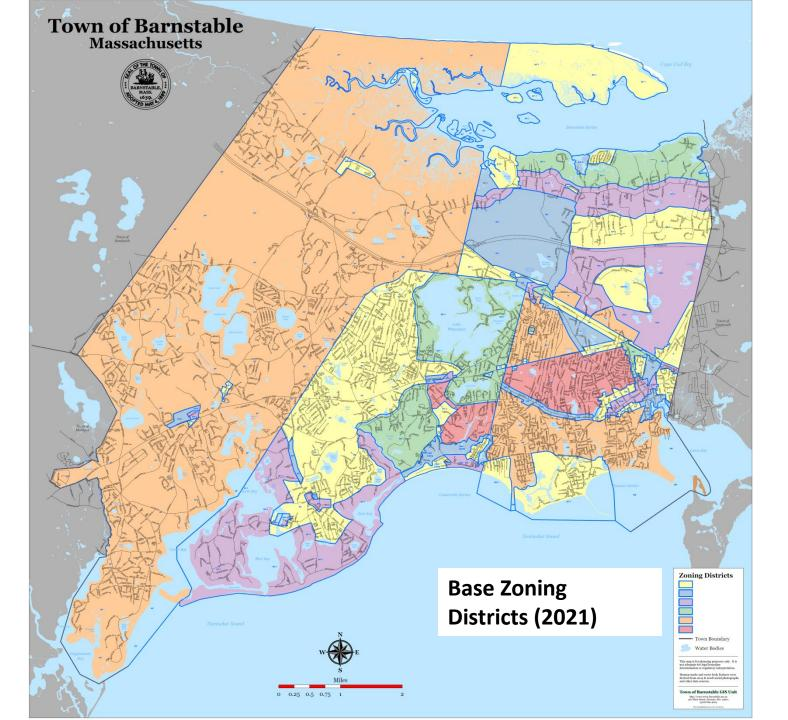


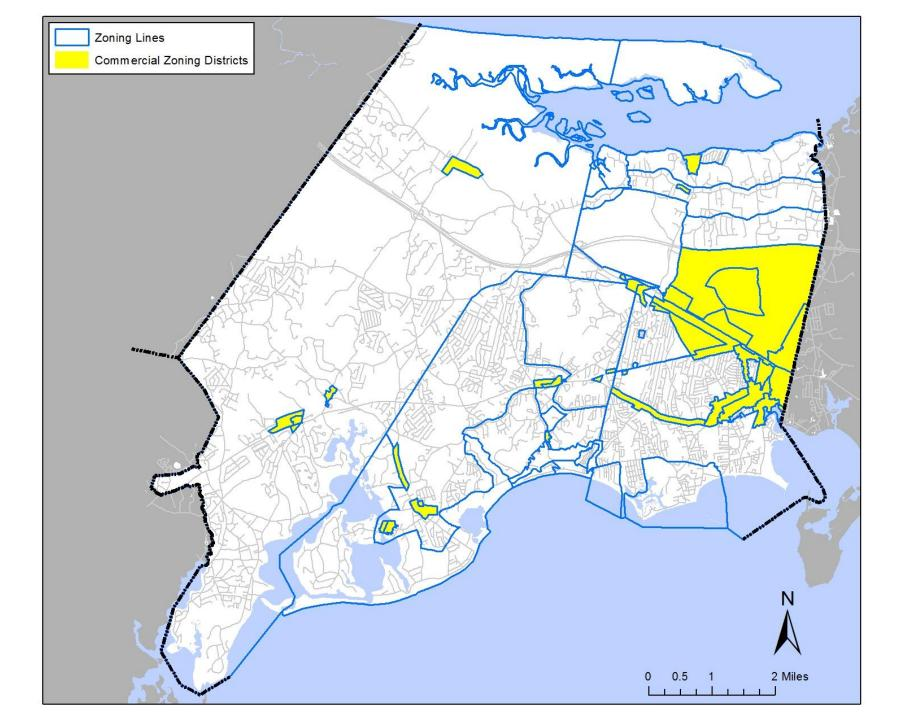




Town of Barnstable Zoning and Overlay Districts

Zoning Districts	HVB: Hyannis Village Business District	RC-1: Residence C1 District
B: Business District	IND: Industrial District	RC-2: Residence C2 District
BA: Business A District	INDltd: Industrial Limited District	RD-1: Residence D1 District
CBD-CB: Craigville Beach District	MB-A1: Marine Business A1 District	RF: Residence F District
CBD-CRNB: Centerville River North Bank	MB-A2: Marine Business A2 District	RF-1: Residence F1 District
CBD - CV: Centerville Village	MB-B: Marine Business B District	RF-2: Residence F2 District
CBD - LBSB: Long Beach Short Beach	MMVD: Marstons Mills Village District	RG: Residence G District
CVD: Centerville Village District	OM: Office Multi Family Residential District	S&D: Service and Distribution District
GM: Gateway Medical District	R-2C: Pond Village DCPC	SD-1: Service and Distribution District 2
MS: Medical Services District	RAH: Residence Affordable Housing District	TD: Transportation Hub District
HB: Highway Business District	MAH: Multi Family Affordable Housing District	UB: Urban Business District
HD: Harbor District	SF: Single Family Residential	VB-A: Village Business A District
HG: Hyannis Gateway District	RB: Residence B District	WBVBD: W Barnstable Village District
HO: Highway Office District	RC: Residence C District	
Zoning Overlay Districts DTRSZ	MSOD RSASRADPOD	
AUOD GMSPOD	PUDOD SCCRCOD	
DOD MMOD	RPOD SCROD	





Residential Zoning Districts

District	Minimum Lot Area (sqft)	Minimum Lot Frontage	Minimum Lot Width	Front	Side	Rear	Maximum Building Height
RB	43560	20	100	20*	10	10	30
RD-1	43560	20	125	30*	10	10	30
RF-2	43560	20	150	30*	10	15	30
R-2C	87120	20	-	30	15	15	30
RC	43530	20	100	20	10	10	30
RD	43560	20	125	30	15	15	30
RF-1	43650	20	125	30	15	15	30
RG	65000	20	200	30	15	15	30
RC-1	43560	125	-	30*	15	15	30
RF	43560	150	-	30*	15	15	30
RC-2	43560	20	100	20*	10	10	30

Section 240-11 RB, RD-1 and RF-2 Residential Districts

As an Accessory Use to a Single-Family Dwelling

 Renting of rooms for not more than three nonfamily embers by the family residing in a single family home.

As a Conditional Use by Special Permit

 Renting of rooms to no more than six lodgers in one multiple-unit dwelling.

Section 240-12 R-2C Pond Village District

As an Accessory Use to a Single-Family Dwelling

 Renting of rooms to not more than three nonfamily members by the family residing in a single-family residence.

Section 240-14 RC-1 and RF Residential Districts

As an Accessory Use to a Single-Family Dwelling

 Renting of rooms for not more than three nonfamily members by the family residing in a single-family dwelling.

As a Conditional Use with a Special Permit

 Renting of rooms to no more than six lodgers in one multiple-unit dwelling.

Residential Districts

Differences in residential zoning districts, include, but are not limited to, regulations on:

- Keeping & stabling of horses
- Bed & breakfasts
- Home occupations

Residential Zoning Districts

- RAH Residence AH District
- MAH Multi-Family Affordable Housing MAH District
- PIAHD Private-Initiated Affordable Housing Development

Non-Residential Zoning Districts

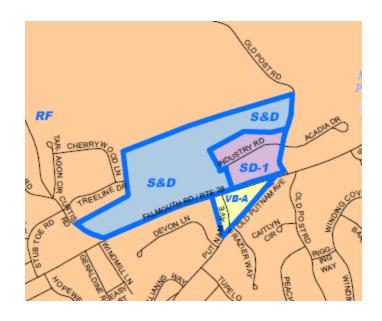
District	Minimum Lot Area (sqft)	Minimum Lot Frontage	Minimum Lot Width	Front	Side	Rear	Maximum Building Height
В	-	20	-	20*	-	-	30
ВА	-	20	-	20	-	-	30
UB	-	20	-	20*	0*	0*	30
НВ	40000	20	160	60*	30#	20	30
НО	87120	200	-	45	15	20	30

Non-Residential Districts

District	Minimum Lot Area (sqft)	Minimum Lot Frontage	Minimum Lot Width	Front	Side	Rear	Maximum Building Height
IND LTD	90000	20	200	50	30	30	30
IND	90000	20	200	60	30	30	30

Service & Distribution Districts

District	Minimum Lot Area (sqft)	Minimum Lot Frontage	Minimum Lot Width	Front	Side	Rear	Maximum Building Height
S&D	43560	20	160	60	25	40	30
SD-1	13560	150	-	45	15	20	30



Village Districts

VB-A Village Business A

MMVD Marstons Mills Village District

WBVD West Barnstable Village District

DCPC Districts

- Centerville Village District
- Craigville Beach District
 - Long Beach/Short Beach
 - Craigville Beach
 - Centerville River North Bank
 - Craigville Village

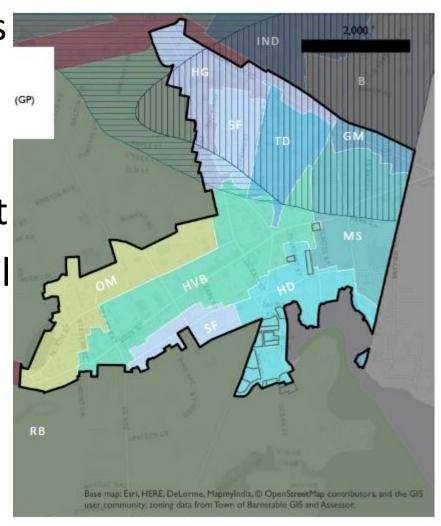
Working Harbor Districts

District	Minimum Lot Area (sqft)	Lot	Minimum Lot Width	Front	Side	Rear	Maximum Building Height	
MB-B	7500	20	75	10	30#	30	30	Barnstable Harbor
MB-A1	10000	20	-	-	-	-	30	Little Island (west)
MB-A2	10000	20	-	-	-	-	30	Little Island (east)



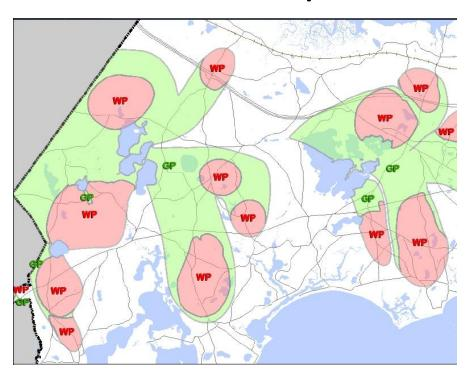
Downtown Hyannis Districts

- Hyannis Village Business
- Harbor District
- Office-Medical
- Medical Services District
- Single Family Residential
- Hyannis Gateway
- Gateway Medical
- Transportation Hub



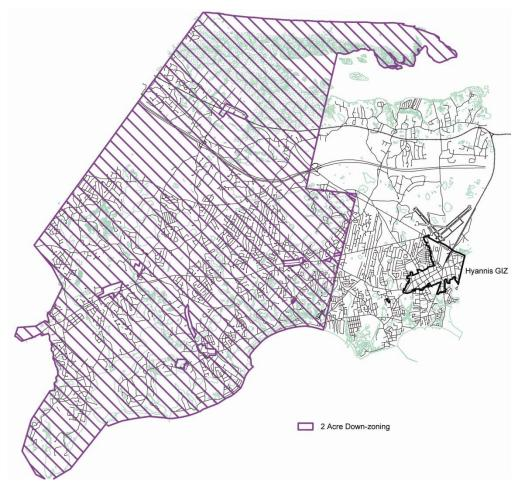
Groundwater Protection Overlays

- AP Aquifer Protection Overlay District
- GP Groundwater Protection Overlay District
- WP Well Protection Overlay District



Resource Protection Overlay

RPOD Resource Protection Overlay District



Overlay Districts

- Shopping Center Redevelopment Overlay
- Senior Continuing Care Retirement Overlay
- Medical Services Overlay
- Adult Use Overlay
- Former Grade 5 School Planned Unit Development Overlay
- Medical Marijuana Overlay
- Ground Mounted Solar Photovoltaic Overlay

Overlay Districts

- Dock and Pier Overlay District
- Recreational Shellfish Area and Shellfish Relay Area Dock and Pier Overlay District

Other Articles

- Accessory Uses
- Off-Street Parking
- Signs
- Nonconformities
- Personal Wireless Communication
- Growth Management
- Definitions

Other Articles - Administration

- Site Plan Review
- Special Permits
- Variances
- Enforcement